A new nature-park in the Turcot yards Enhancement of the Saint-Jacques Escarpment Ecoterritory

Public Consultation - Information Session September 25, 2018

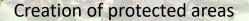
### **Presentation Overview**





Over the past few years, we have all become aware of the importance of having nature present in our environment.

The Policy was adopted in 2004 and proposes actions and directions to protect and enhance natural habitats.



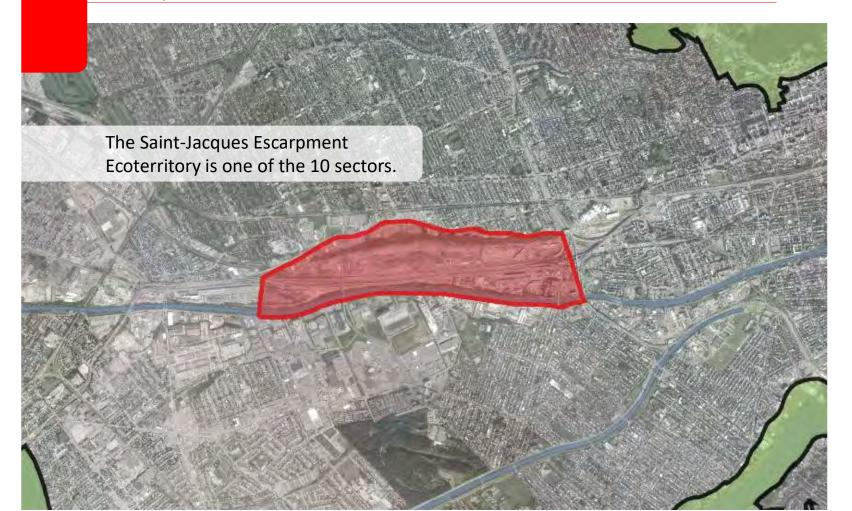
Presently, the protected areas represent 6,1% of the territory. In 2015, the Land Use and Development Plan\* increased the target to 10%, or close to 2000 hectares.

\*Montréal Urban Agglomeration Land Use and Development Plan

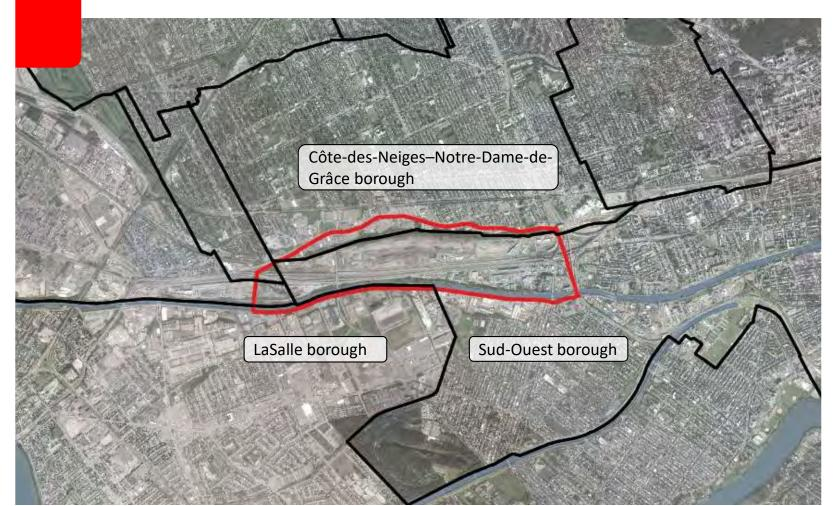
Identifies 10 sectors, known as eco-territories, where the protection, value, and creation of natural areas are considered to be priorities.

Planning in these sectors must reconcile development and conservation, most notably to:

- Maximize biodiversity
- Encourage close ties between nature and the urban population.



### CONTEXT Saint-Jacques Escarpment Ecoterritory



### CONTEXT Saint-Jacques Escarpment Ecoterritory







Boul, de Sainte-Anne-de-Bellevue-

ÉCHANGEUR TURCOT

### Creation of a green strip at the foot of the escarpment:

- To create a buffer zone to enhance the natural environment of the escarpment
- To create wildlife habitat to encourage biodiversity





This green strip will include:

- Different types of natural settings (pond, prairie, woods)
- A multi-purpose trail for walking and cycling

The Ministry consulted citizens on this project last March







### Enhancement of the local road network:

ÉCHANGEUR TURCOT

Boul Angrignon

- Creation of new urban boulevards lined with trees, sidewalks and cycling paths.
- Begin the transformation of rue Notre-Dame which will be completed by the Ville de Montréal.

Boul, de Sainte-Anne-de-Bellevue

## The Saint-Jacques Escarpment Ecoterritory after Turcot

The relocation of the transportation routes will free up an area of nearly 43 hectares. This space represents a great opportunity to help achieve the goal of 10% of the territory as protected naturals areas.



Reduce pressure on the Saint-Jacques Escarpment. Creation a protected area of 30 hectares. To achieve this, only 25% of the area can be developed (paved surfaces, sports fields, etc).

Located in an urban environment, the new park will offer its visitors a degree of closeness to nature. It will favour discovery, relaxation and recreational activities.

To further improve the quality of life of citizens, the enhancements proposed are also concrete actions to adapt to climate change.





#### The wooded areas will allow for:

- Creation of cool areas
- Increased vegetation cover (canopy)
- Increased biodiversity
- Improved air quality
- Improved neighbourhood life





#### The prairie areas will allow for:

- Wildlife habitat that is becoming more and more rare in Montréal
- Increased biodiversity
- Slowing of stormwater runoff and increasing its infiltration into the ground





#### The wetlands areas will allow for:

- Directing stormwater towards a water body to avoid a surcharge of the sewer system
- A reminder of "lac à la Loutre" and the "rivière Saint-Pierre" that once occupied the site
- Increasing biodiversity
- Creation of a significant attraction on the landscape



#### Modulations



#### The modulations will allow for:

- Using the excess compressible soils from the Turcot project while enhancing the landscaping of the park (level of contamination compatible with use as a park)
- Diversifying the landscape
- Creation of a variety of view points
- Diverse activities (e.g. mountain bike trails, tobogganing)



#### North-South Link



The North-South Link for pedestrians and cyclistes will allow for:

- Extend the park over Autoroute 20 and the railway tracks to join the green strip
- Mark the entranceway to the Ville de Montréal
- Facilitate and encourage active transportation in the area



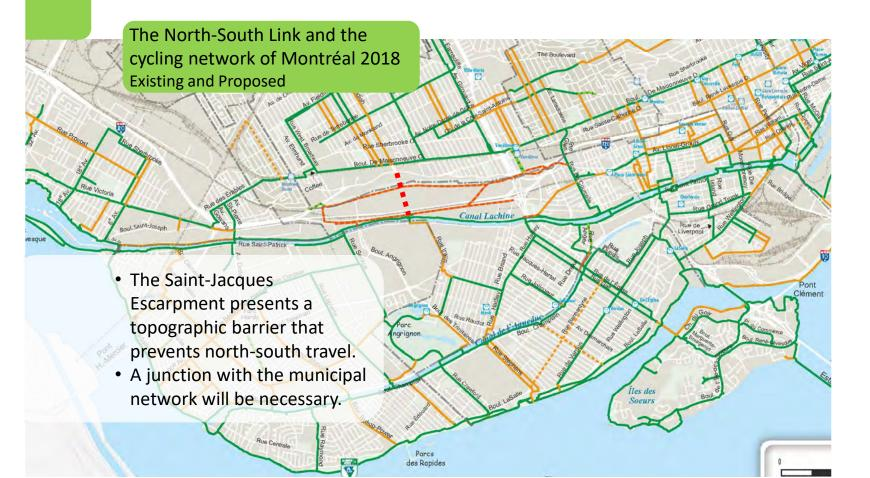
North-South Link



This link will allow connections between:

- $rac{1}{1} A. Top of the escarpment$
- Structure B. Green link below
  - C. Nature-park
  - ∫ D. Municipal cycling network
  - Path E. Canal de Lachine

## Proposal for a New North-South Link



## Your Expectations

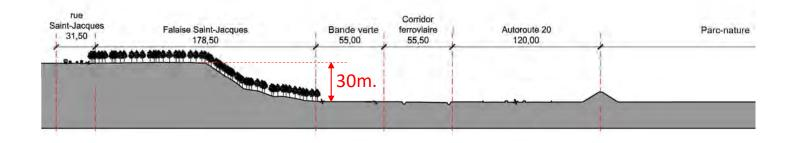
#### North-South Link



Certain orientations will have a significant impact on its feasibility, mainly the willingness to create a direct transit link.

The crossing of the escarpment, measuring nearly 30 meters high represents a major challenge.

In order to guide the evaluation of the feasibility of this link, the Ville de Montréal wishes to know your expectations regarding this link.



## Your Expectations





The proposed developments will create an environment ideal for escape and discovery of nature.

A network of trails for pedestrians, runners, cyclists or skiers for leisure and physical activity.

In order to create a project that reflects you and responds to your needs, the Ville de Montréal wishes to know your expectations relative to the project.





The North-South Link will allow for a connection between the new nature-park, the Saint-Jacques Escarpment and the green strip. In total, these green spaces will total an area of 60 hectares. The creation of this new parc requires consideration of the integration and benefits of this new green space in the urban context, notably:

- With the neighbourhood at the top of the escarpment
- Links with the Lachine Canal
- Links with the neighbourhoods to the south of the future park.

These will allow a connection between the new green space to the existing greenway to the south of the Lachine Canal. In order to create a project that reflects you and responds to your needs, the Ville de Montréal wishes to know your expectations.

Thank you in advance for your collaboration. Now, we want to hear from you...