#### **Anton Dubrau**

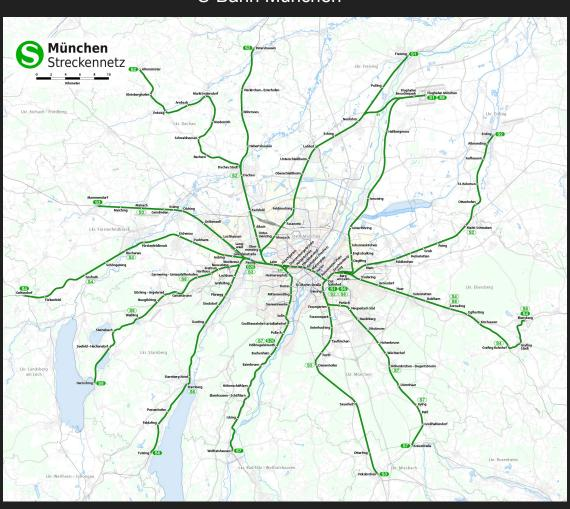
# The Vision of Montreal's Downtown at the Core of a Poly-Centric City And How to Get there With Public Transit

A Contribution to the Office de la Consultation Publique de Montréal on the "Strategie Centre-Ville".

The Poly-Central City

Built With an S-Bahn

#### S-Bahn München

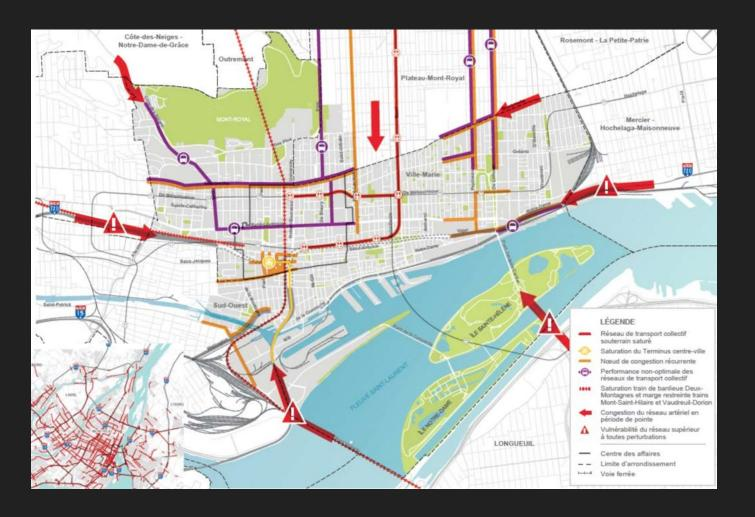




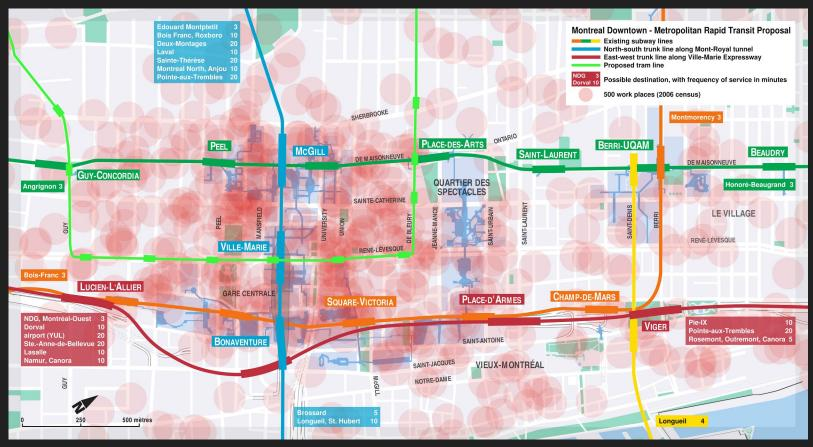
Proposal:

An S-Bahn for Montreal using

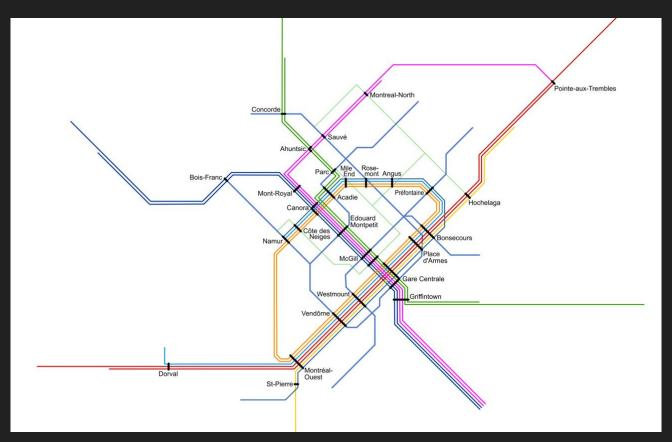
A North-South & East-West Trunk-Tunnel



## Proposal: A North-South & East-West Tunnel Connecting to Branches Covering the whole Region



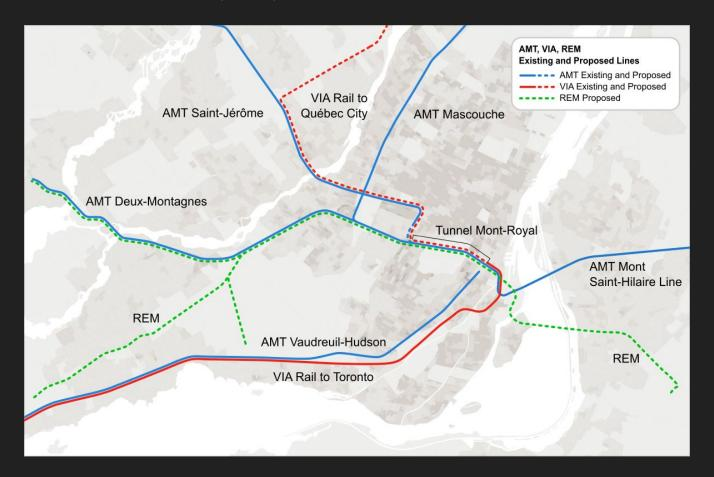
## Proposal: A North-South & East-West Tunnel Connecting to Branches Covering the whole Region



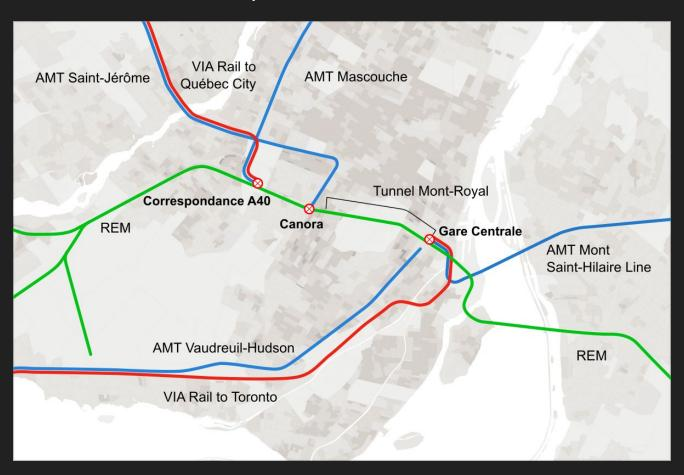
The REM:

The North-South Tunnel?

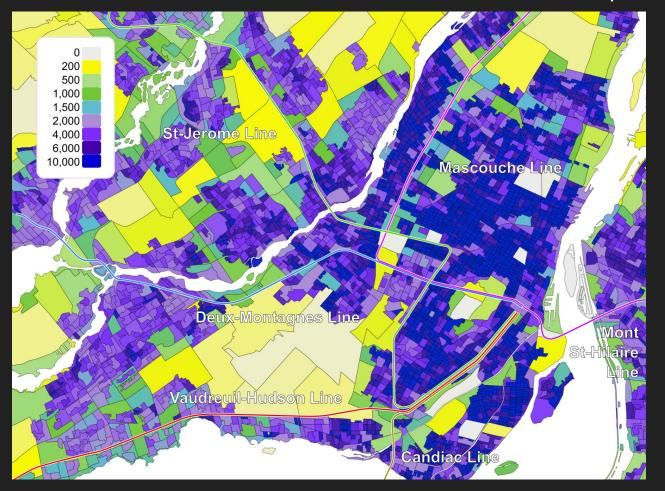
#### Plans: AMT, VIA, REM all want to use the Tunnel



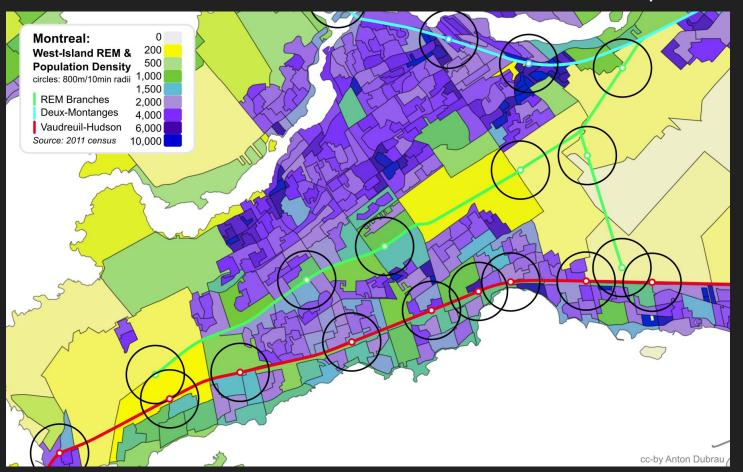
#### REM will Monopolize the tunnel, force transfers



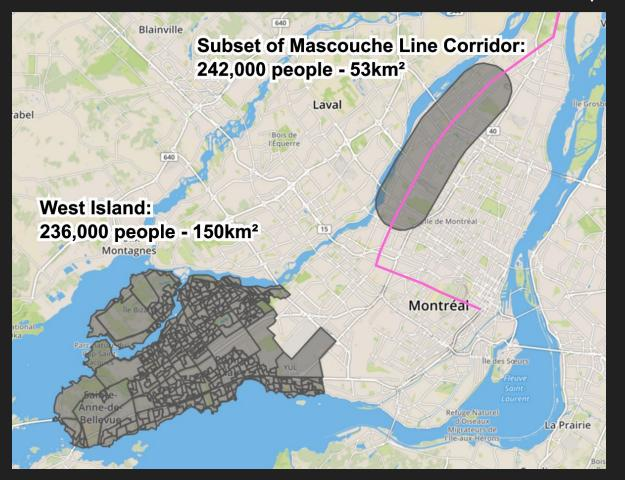
#### Bad Trade off: St-Jerome and Mascouche line have more Population



#### Bad Trade off: St-Jerome and Mascouche line have more Population



#### Bad Trade off: St-Jerome and Mascouche line have more Population



### REM peak capacity increases are surprisingly small

	Existing Systems	Existing Systems & Improvements	REM Service Level 1	REM Service Level 2	REM Service Level 3
Tunnel Mt Royal total capacity	10,000	20,000	12,000	13,500	24,000
Tunnel Mt Royal Seated capacity	4,000	8,000	2,400	2,700	4,800
Champlain Bridge Total Capacity	12,428	?	12,000	13,500	24,000
Champlain Bridge Seated Capacity	6,736	?	2,400	2,700	4,800

### **REM Issues:**

#### Monopolization of the Mount Royal Tunnel:

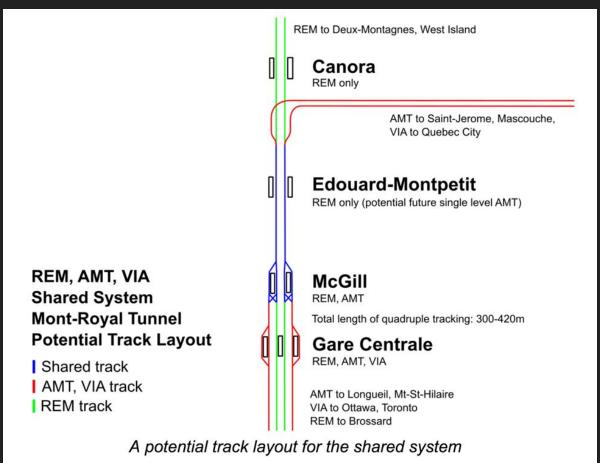
- No Access for VIA, AMT
- Population Near AMT lines are bigger than near West Island
- Overall Capacity Increases Small
- Many dense, populated areas will not have direct access to downtown

#### Result:


- Less overall transit ridership
- Less strengthening of Employment Centres of Downtown
- More Cars downtown, lower quality of life

We Need a Shared System

#### A Shared System

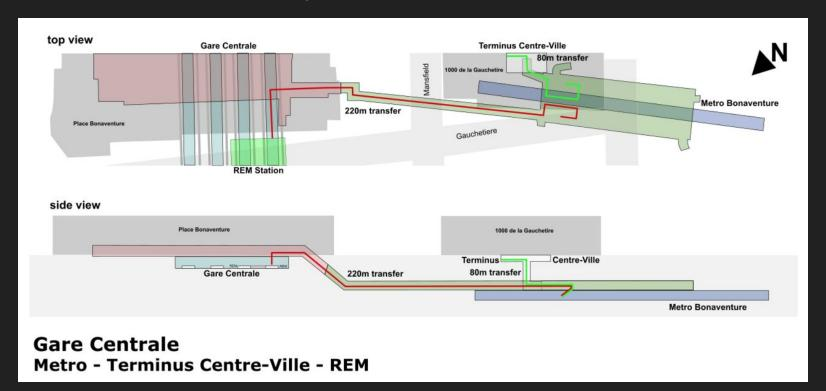


#### A Shared System - Potential McGill Station Layout

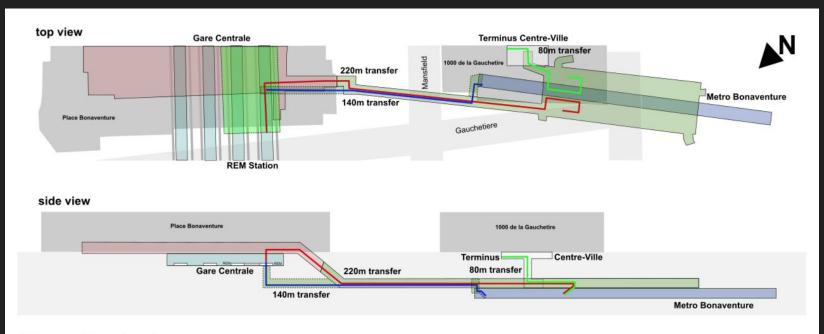


REM: Long Transfers At Gare Centrale

### REM Proposal so far - 220m transfer

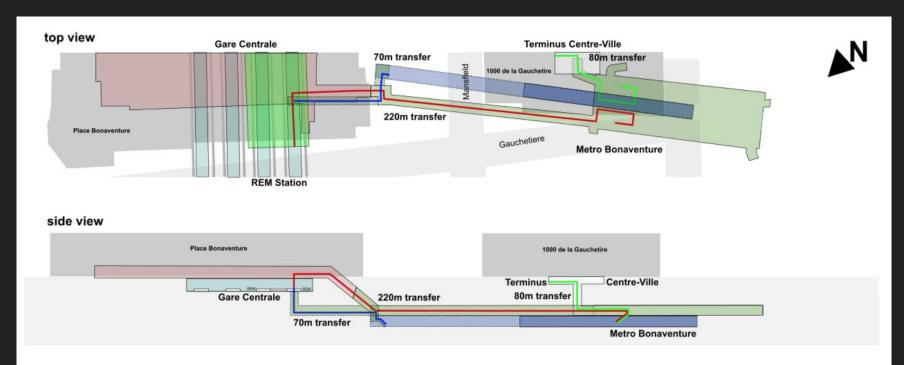


### Small Improvements - 140m transfer



**Gare Centrale Metro - Terminus Centre-Ville - REM** 

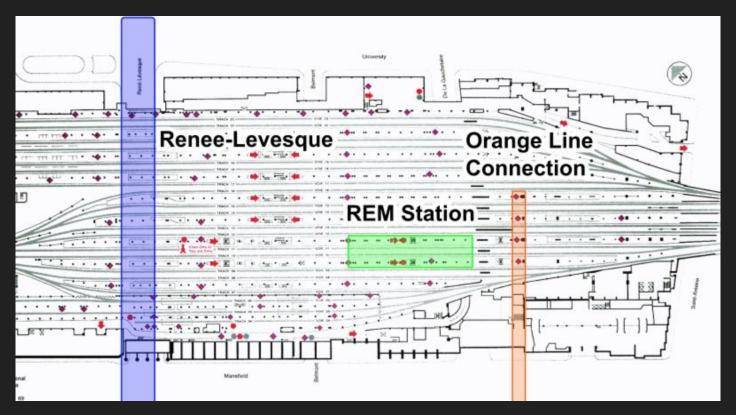
#### Large Improvements - 70m transfer



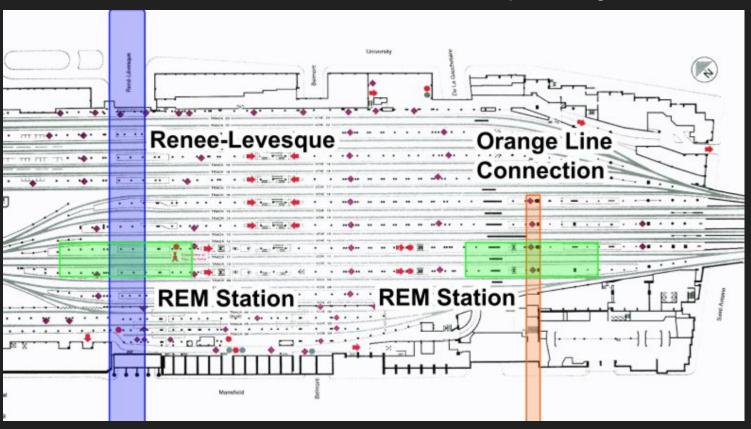
Gare Centrale

Metro - Terminus Centre-Ville - REM Moved Metro Station

### Gare Centrale Current REM Proposal (top view)



## Improved Layout: two stops to minimize transfers and maximize passenger flow



## Griffintown, the Old Port, Pt-St-Charles

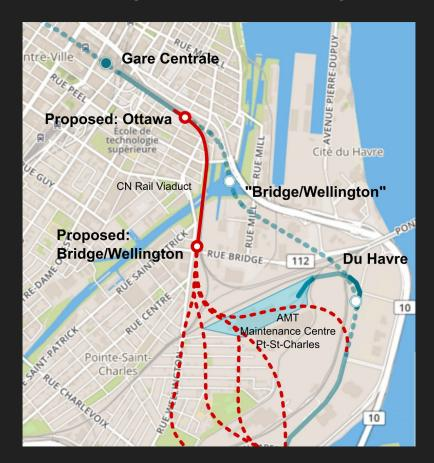
REM: bypassing

## Original Proposal Included stations at Griffintown/Old Port and Griffintown/Pt-St-Charles




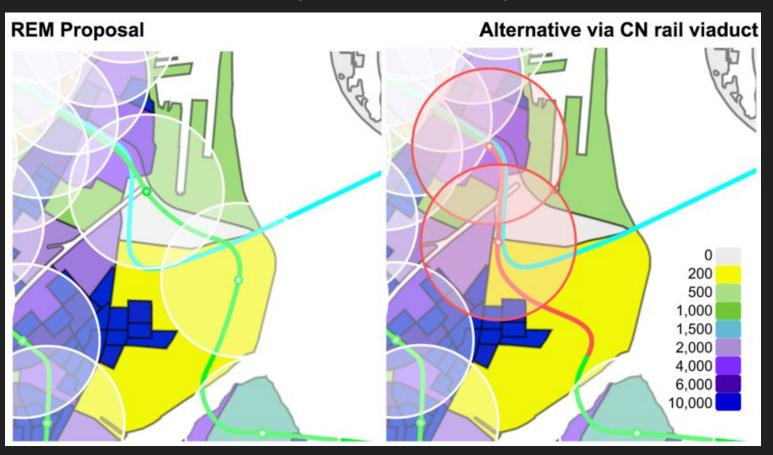
### Now Proposal: Stations away from Populations





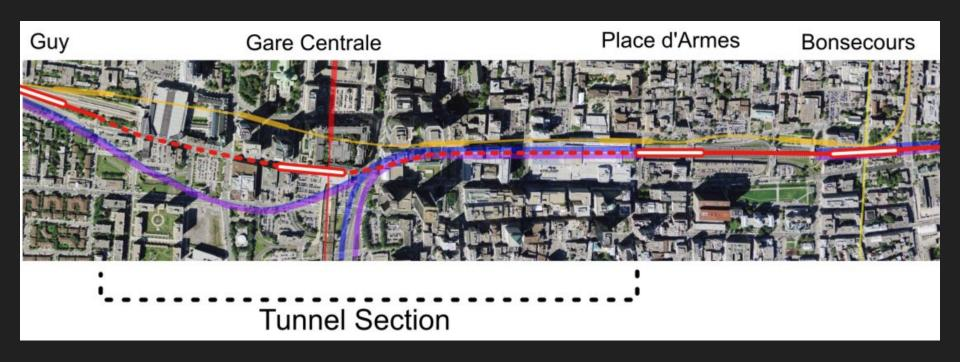







The East-West Tunnel Idea

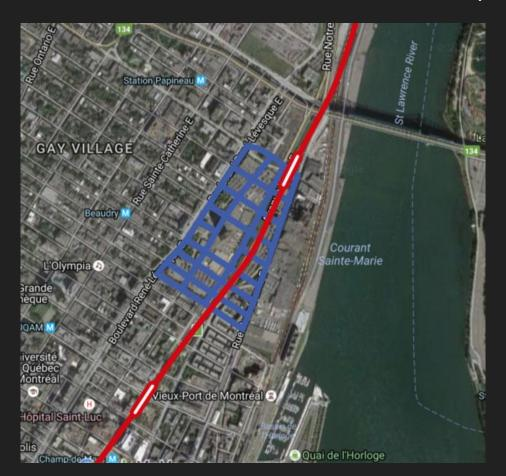
## East-West Tunnel: Tunnel is short if ROW of A-720 can be re-used



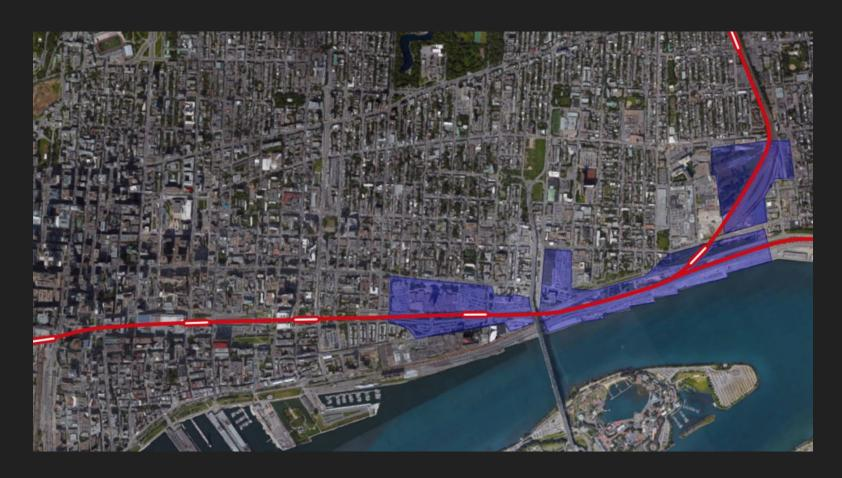
## East-West Tunnel: Tunnel is short if ROW of A-720 can be re-used



#### Urbanized Radio-Canada Area with Station at Papineau



#### Possible Revitalization Areas in Eastern Downtown



### Thank You